

Don

Alex

Mirones

Avery

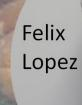
Florida Department of Transportation District Six

Transportation Systems Management & Operations 1001 NW 111th Ave, Miami, FL 33172 (305) 470-5757 • SunGuide.info









Rulx

Belizaire



Agenda



ITEM	DESCRIPTION
1.	Purpose of Meeting
	This meeting serves as an open forum for TIM stakeholders to highlight, share activities, initiatives, projects, and events regarding incident management. It provides partners an opportunity to network, raise questions, and share best practices and lessons learned to maximize communication and coordination.
2.	Introduction of Attendees
3.	TIM Updates
	Special Events
	Responder Safety
	Construction Projects
ž.	Rapid Incident Scene Clearance (RISC) Program
3.	Construction Updates
	Anthony Sabbag
4.	Open Discussion
5.	Adjournment






Key Largo Bridge Walk/Run

- November 13 14, 2021
- Half Marathon Run & 5K Run/Walk
- Jewfish Creek Bridge
- MM 106.3 MM 112.7
- Dynamic Message Sign Support









The SMART Ride 2021

- November 19 21, 2021
- Southernmost HIV/AIDS Ride
- Ride Approximately 165 Miles
- Miami to Key West









Annual Cops Ride for Kids

- December 4, 2021
- City of Doral to Jewfish Creek Bridge
- 51 Miles
- St. Jude Children's Research Hospital
- Police Officer Assistance Trust





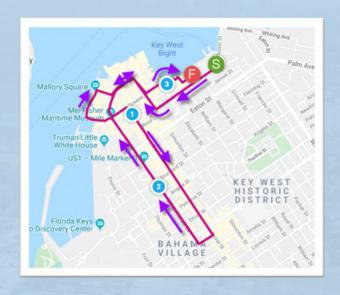


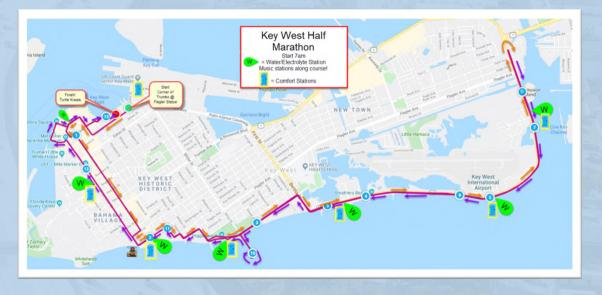


City of Key West Half Marathon & 5K

- Sunday, January 16, 2022
- Impacts US 1 South
- Race Through Key West











Annual Blessing of the Fleet

- Whale Harbor in Islamorada
- January 2022







7 Mile Bridge Incident




Details

- April 12, 2021
- Sailboat vs. Energy Service Powerline
- 30,000 Customers Out of Power

Devices

- 16 Cameras
- 3 Dynamic Message Signs
- 23 Traffic Signals







Responder Safety



Move Over Press Event

- Hosted by FDOT District Six
- August 27, 2021
- Raise Awareness of the Move Over Law and Safety of Our Responders
- Media Coverage
 - o CBS Channel 4
 - o NBC Channel 6
 - o WSVN Channel 7
 - o ABC Channel 10
 - o Telemundo Channel 51





Responder Safety



Florida's Move Over Law

- May 1, 2002
- Emergency Vehicles
- Sanitation Vehicles
- Utility Service Vehicles
- Wreckers

Amendment Effective July 1, 2021

- Maintenance Vehicles
- Construction Vehicles



MOVE OVER, or if unable to safely do so, SLOW DOWN when approaching an emergency vehicle.









Crash Responder Safety Week



Crash Responder Safety Week (CRSW)

- Formally Known as National Traffic Incident Responders Awareness Week
- National Campaign
- November 8 14, 2021

Awareness Efforts

- News Flashes on Sunguide.info
- Dynamic Message Signs
- Responder Safety Pamphlets
- Social Media Blitz



FDOT District 6 @MyFDOT_Miami · 21m

November 8-14 is Crash Responder Safety Week, but safety is a daily job. Stay alert, do your part, and move over so that everyone gets home safe! #CRSW #FDOT #Safety





Responder Training Program

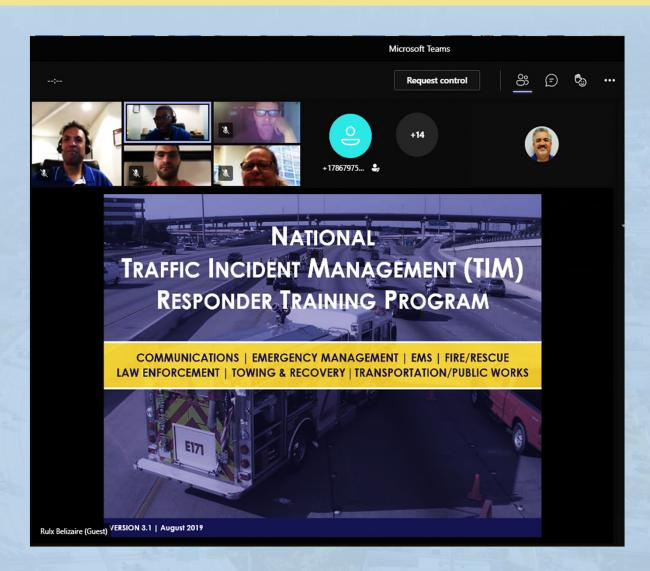


Details

- Online Live Trainings
- Additional Certified Trainers
- Register on SunGuide.info

Upcoming Trainings

- December 2021
- March 2022
- June 2022

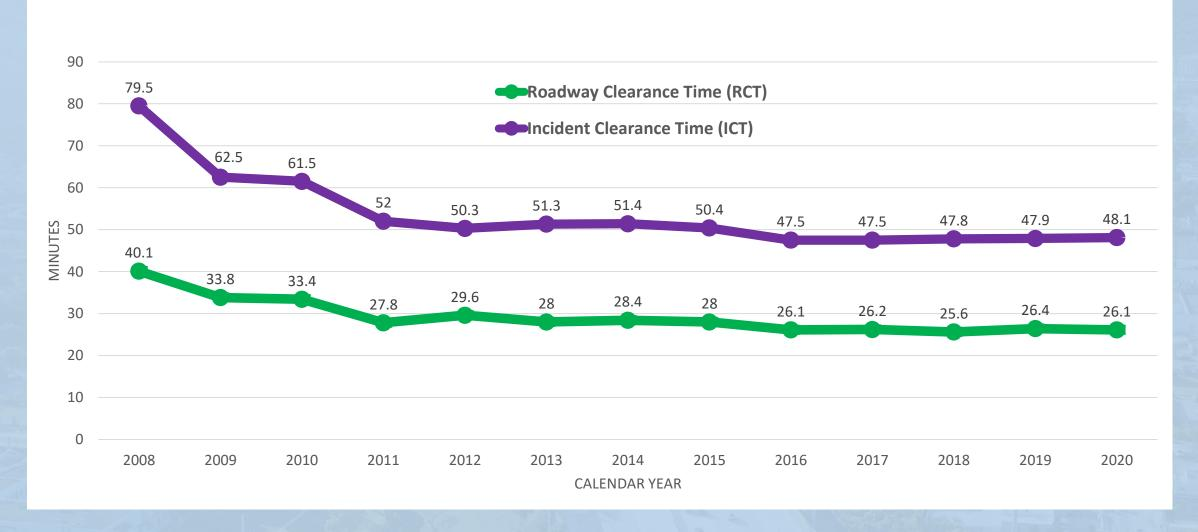




TMC









Traffic Information

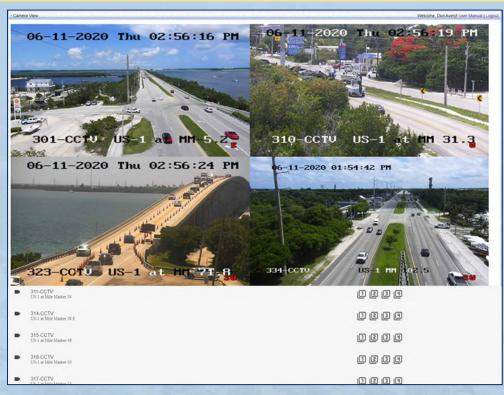


Responders Site

- Created for First Responders & TIM Teams
- View Traffic Camera Images
- Live Access to TMC Event List
- Direct Link from Event to Camera

FL511 Website & Mobile App

- Statewide Website
- Live Streaming Video
- Voice Interaction
- Road Closures







Keys COAST Project



Connecting Overseas to Advance Safe Travel

- First Connected Vehicles Project in the District
- Connected Vehicle Applications
 - CVO06 Freight Signal Priority
 - CVO08 Smart Roadside and Virtual WIM
 - PS03 Emergency Vehicle Preemption
 - PT09 Transit Signal Priority
 - TM04 CV Traffic Signal System
 - TM18 Drawbridge Management
 - VS02 Vehicle to Vehicle (V2V) Basic Safety
 - VS12 Pedestrian and Cyclist Safety
- Automated Traffic Signal Performance Measures (ATSPM)
- Security Credential Management System (SCMS)
- Smartphone Application





Keys COAST Project





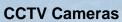
250 On-Board Units



On-Board Unit
Human Machine Interface









59 Roadside Units Cellular (C-V2X)





Weigh-in Motion (WIM)
System



Emergency Vehicle Preemption



Drawbridge Management



Keys COAST Project Location Map



National Park

North Key Largo



Anticipated Project Benefits



Keys COAST project is aligned with FDOT's VITAL Few

- > Improve Safety
 - Improve pedestrian/bicyclist safety
 - Reduce red light violations
- > Improve Mobility
 - Reduce travel time for motorists, freight, transit
 - Reduce number of stops for emergency responders
- > Innovative Build CV and ATSPM Capability
- > Work Force Development



Project Schedule / Timeline



2019

- Systems Engineering
- Project Development
- Stakeholder Coordination

2020

- Procurement
- Initiate Before Study
- Stakeholder coordination

2021

- Project Letting (June)
- Begin Project Deployment
- Stakeholder coordination

2022

- Project Deployment
- Integration and Testing
- Stakeholder coordination

2023

- Project Operational (May)
- After Study -Evaluation

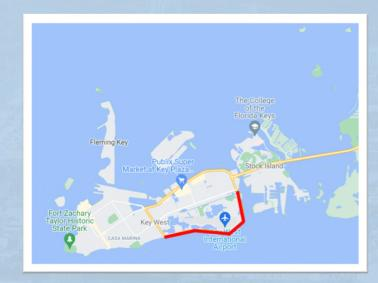


Construction Projects



US 1/S Roosevelt Blvd from Bertha St to Smathers Beach

- Roadway Improvement Project
- Three Pedestrian Crossings with High- Intensity Activated Crosswalk (HAWK) Pedestrian Signals
- Elevating the Roadway
- Drainage System
- Pump Station







Construction Projects



Roadway Project in Tavernier

- Drainage, Signalization, and Electrical Conduit
- Mile Marker 92.6
- Non-Peak Lane Closures

Hurricane Irma Repair Project

- Repairing Embankment Washouts
- Repairing Existing Pavement Shoulders
- MM 33 to MM 79
- Non-Peak Lane Closures







Construction Projects



Bridge Repair/Rehabilitation Project

- Channel 5 Bridge
- Repairing Columns
- Concrete Restoration to Footers
- No Closures

Old Seven Mile Bridge Project

- Repairing Concrete Columns
- Repairing Bridge Deck
- No Closures







Rapid Incident Scene Clearance (RISC)











Rolled Over Dump Truck



Commercial Vehicle Crash











Heavy-Duty Fixed Wrecker

Heavy-Duty Rotator

Recovery Support Vehicle







Skid-Steer Loader



Roll-Off Dumpsters



Flatbed





US 1 Southbound at MM 62

- July 22, 2021
- Vehicle in the Water
- RISC Activated
- Stage Resources







US 1 Southbound at MM 62

- Dump Truck
- All Lanes Blocked
- Landoll Required
- Two Heavy-Duty Wreckers








US 1 Southbound at MM 62

- Continued Work on Shoulder
- Truck Parts in the Water
 - o Tires
 - o Battery
 - o Fuel Tank
 - o Truck Parts









Contact Information



Felix Lopez
IM Program Manager

Felix.Lopez@sunguide.info

Office: 305-640-7353

Mobile: 305-606-2727

Rulx.Belizaire@sunguide.info

Desk: 305-640-7316

Mobile: 305-733-6060

SunGuide Website - https://sunguide.info/incident-management-service/tim-team/



Thank You



Buzzed Driving Is Drunk Driving



Drinking and Driving Don't Mix!