

FLORIDA DEPARTMENT OF TRANSPORTATION - DISTRICT SIX

TRANSPORTATION SYSTEMS MANAGEMENT & OPERATIONS (TSM&O)

1001 N.W. 111 Avenue Miami, Florida 33172

Phone: 305.470.5757 Fax: 305.470.5832 SunGuide.info

TSM&O Summary Report – February 2022

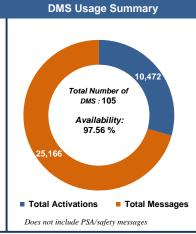
Milestones

- Coordinated with Project Managers and CEI for various construction closures. Created all pre-event and construction messaging plans for: I-395/SR 836/I-95 Design-Build, SR 5/US 1 Keys COAST CV Pilot Project, Wrong Way Driving Detection System (Multiple Locations), Express Lane Tubular Marker Maintenance, ITS Device Replacement Projects, SR 5/Old Seven Mile Bridge from Knights Key to Pigeon Key, and US 1 Keys Construction (Multiple Projects)
- · Special event coordination for Miami International Boat Show
- Completed 2070 controller firmware upgrade for all locations in the Monroe County Traffic Signal System
- Conducted tour for Autopistas Metropolitanas from Puerto Rico

TMC Operations



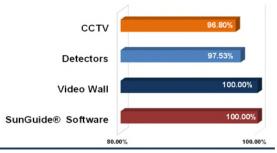




Systems Maintenance

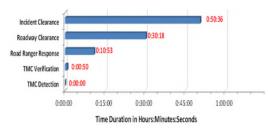
ITS System Availability (FDOT Non-Operational)

Subsystem	February 2022	Target
TMC Systems (critical)	99.98%	≥99.90%
TMC Systems (non-critical)	99.73%	≥98.00%
www.sunguide.info	100.00%	≥98.00%



TMC Operations Performance

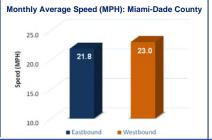
	Non-Toll General Use Lanes		Express Lanes	
Performance Measure	February 2022	Target	February 2022	Target
DMS Efficiency (Lane Blockage)***	100%	≥95%	100%	100%
TMC Operator Error Rate (Lane Blockage)***	0.17	≤0.20	0.09	≤0.10
TMC Operator Error Rate (Non-Lane Blockage)	0.08	≤0.20	0.07	≤0.10
Road Ranger Dispatching Average (Lane Blockage)	0:00:24	≤0:02:00	0:00:21	≤0:00:60
Event Confirmation Average (Lane Blockage)	0:00:55	≤0:02:00	0:00:32	≤0:00:60
Time to Post DMS Average (Lane Blockage)	0:01:24	≤0:03:00	0:01:01	≤0:01:30
Agency Notification Average (Lane Blockage)	0:01:37	≤0:07:00	0:01:18	≤0:04:00
***As of June 1, 2021, values are computed from randomized sampling for lane blockage events.				

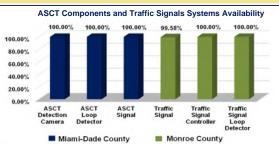


Active Arterial Management

Miami-Dade County SW 8th Street ASCT Pilot Project from SW 142nd Avenue to SW 67th Avenue and Monroe County Traffic Signal System (MCTSS) from MM4.4 to MM106.5 Monday – Friday from 7:00 am - 7:00 pm







1 | P a g e File Code: 502.4.3.1 Publication Date: March 10, 2022